Quick reference guide



Raising an Authority to Access request through Permitted is for access only. Works should be planned and approved before the access permit process begins.

Authority to Access requests (WAPs*) are required every time you need to access any portion of the site.



The mandatory requirements for an Authority to Access Request (ATA) must contain:

- The scope of work being performed (including inspections)
- · Where the work will be conducted
- The date and time required
- All individual(s) that will be attending site.

Authority to Access requests (WAPs*) will be reviewed to determine if the request to access site is valid and all information provided is sufficient.



Tip

Once you've created your first ATA, you can duplicate a new ATA from a previously approved one.

Navigate into your approved ATA and select the "More" option and then "Create from WAP". This will then copy all your details across (Scope of work, locations, attendees, attached documents and risk identification questions). You'll just need to select the new dates and modify any details if they've changed.



Support

Queries around the type of work, hazards, locations, dates/times can be raised with your Site Contact.

Queries around issues with Permitted (logging in, adding attendees, additional sites) are managed by the Transurban Service Desk.

Phone: 1300 166 214 Email: TechnologyServiceDesk@transurban.com

*WAPs – "Work Authority Permits" is the term used in Permitted for an Authority to Access request.

Request an Authority to Access

Any individual with verified qualifications can create an Authority to Access (ATA) request.

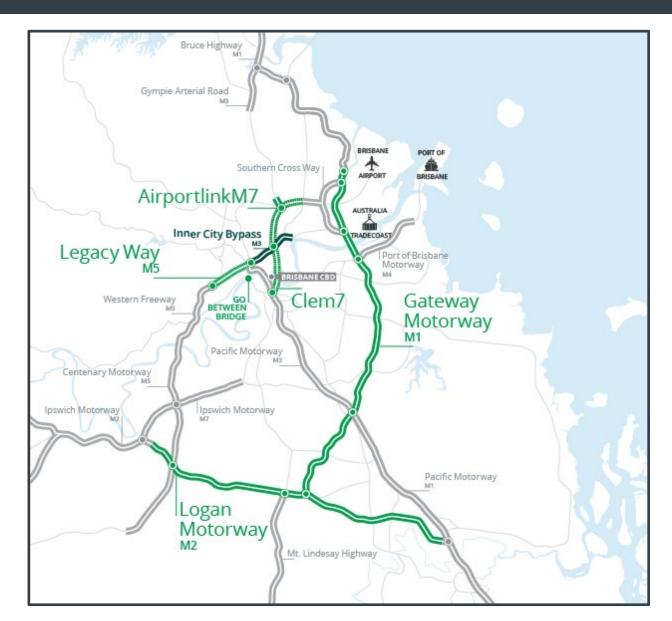
- 1. Select Create > Create WAP. Then select the Site (All sites linked to your company will be displayed)
 - The icons under the site required should be all green. If you can't proceed after selecting the site, hover over the red icons to understand what activities need to be addressed in order to create an ATA.
- 2. Select the zone from the "Select Zone" drop down list.
- 3. Enter a description of the purpose of the access in the "Scope of Works" field. On the first line, provide a summary about what the works entail. Continue to provide more detailed information about what the works are for and where you'll need access to. Ensure you include a prompt in the Scope of Works Section as a reminder to contact the Traffic Control Room prior to commencement and upon completion of works.
- 4. Select all the dates access is required for from the "Select Dates" calendar. Select the site arrival and finish time for each date and select next. Please contract the Transurban Service Desk if the dates/times you need are not shown.
- 5. Search for attendees who will also need access as part of this ATA request (additional attendees can be added to an ATA at a later stage)
- 5. Search and add all required locations you'll need to access. Search for locations using terms like 'Mainline', 'Ramp', 'Tolling', 'VMS' etc. or select from your recently used locations below. Once all required locations have been added, scroll to the bottom and select next. (Refer to page 2 4 for a list of all NSW, QLD and VIC locations).
- 7. Enter the number of keys required and provide the Maximo Work Order number
- 3. Complete the Risk Identification questionnaire and answer all validation questions and upload required documents (SWMS is mandatory)
- 9. Read and "Accept" the ATA Agreement and Confirmation statement and select next. After accepting the Agreement and Confirmation statement the ATA request will move to 'Pending Approval' and Transurban will review your permit.
- When arriving to site, contact the Traffic Control Room prior to the commencement of works. Contact the Traffic Control Room again when leaving site.

Reviews can take up to 10 business days. Editing the ATA will reset this 10-day lead time.



QLD Site Location Details

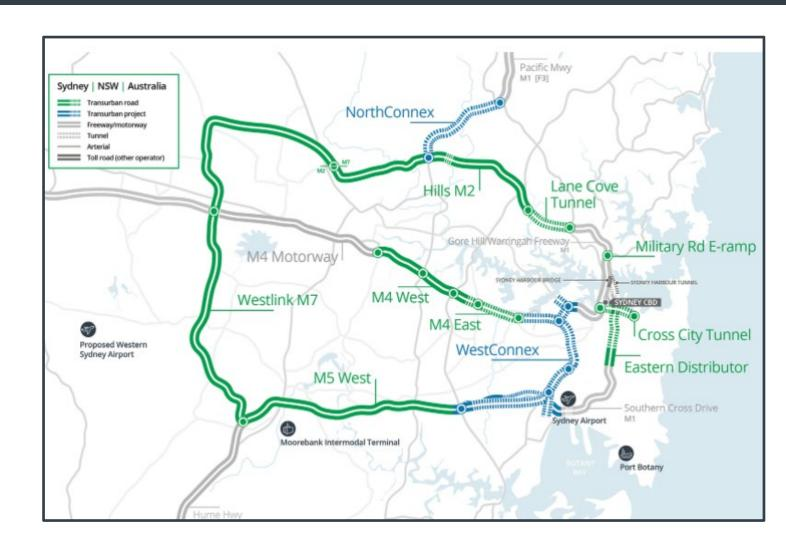
- AirportlinkM7 Page 5 & 6
- Clem7 Page 7 & 8
- Go Between Bridge Page 9
- **Legacy Way** Page 10
- Inner City Bypass Page 11
- Gateway Motorway Page 12 & 13
- Gateway Motorway Extension Page 14
- Logan Motorway Page 15 & 16





NSW Site Location Details

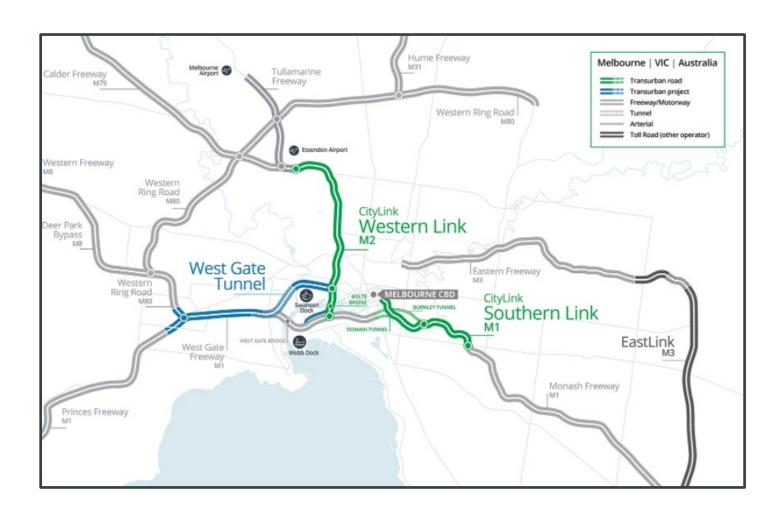
- Cross City Tunnel Page 17
- <u>Eastern Distributor</u> Page 18
- <u>Hills M2</u> Page 19
- Lane Cove Tunnel Page 20
- M5 South West Page 21
- NorthConnex Page 22 & 23





VIC Site Location Details

• <u>CityLink</u> - Page 24 - 27



Quick reference guide



AirportlinkM7

Site: Transurban QLD

Zone: Airportlink M7

(1	of	2)

, p •	
Group	Location
All Zones	TQ Operations Network
Bore Hole	Bore Hole Monitoring Sites - Various
Monitoring	Locations
Building	Network Operations Centre
Building	Remote Operations Control (ROC)
Building	Response Hut Bowen Bridge
Building	Response Hut Toombul
Cable Tunnel EB	Cable Tunnel EB
Cable Tunnel NB	Cable Tunnel NB
Cable Tunnel SB	Cable Tunnel SB
Cable Tunnel WB	Cable Tunnel WB
CMS EB	CMS EB
CMS NB	CMS NB
CMS SB	CMS SB
CMS WB	CMS WB
Mainline EB	All EB carriageway
Mainline EB	XP20 - XP30
Mainline EB	XP30 - XP42
Mainline NB	All NB carriageway
Mainline NB	XP01 - XP10
Mainline NB	XP10 - XP20
Mainline NB	XP20 - XP28
Mainline SB	All SB carriageway
Mainline SB	XP10 - XP01
Mainline SB	XP19 - XP10
Mainline SB	XP29 - XP19

Group	Location
Mainline WB	All WB carriageway
Mainline WB	XP35 - XP22
Mainline WB	XP45 - XP35
Ramp EB	East West Arterial Portal off-ramp
Ramp EB	Gympie Road on-ramp
Ramp EB	Lutwyche Road on-ramp
Ramp EB	Sandgate Rd off-ramp
Ramp EB	Stafford Road on-ramp
Ramp NB	Bowen Bridge Rd on-ramp
Ramp NB	Bowen Bridge Rd to ICB/CLEM7
Ramp NB	Campbell St on-ramp
Ramp NB	CLEM 7 portal on-ramp
Ramp NB	Gympie Road off-ramp
Ramp NB	ICB Portal on-ramp
Ramp NB	Mainline to NB off ramps (Stafford/Gympie)
Ramp NB	Stafford Rd off-ramp
Ramp SB	Campbell St off-ramp
Ramp SB	CLEM 7 portal off-ramp
Ramp SB	Gympie Rd on-ramp
Ramp SB	ICB off-ramp
Ramp SB	Lutwyche Rd / Bowen Bridge Rd off-ramp
Ramp SB	Mainline to SB off-ramp (Campbell/ICB)
Ramp SB	SB on-ramps to Mainline (Stafford/Gympie)
Ramp SB	Stafford Rd on-ramp
Ramp WB	East West Arterial Portal on-ramp
Ramp WB	Gympie Rd off-ramp

Group	Location
Ramp WB	Sandgate Rd on-ramp
Ramp WB	Stafford Rd off-ramp
Smoke Duct EB	Smoke Duct EB
Smoke Duct NB	Smoke Duct NB
Smoke Duct SB	Smoke Duct SB
Smoke Duct WB	Smoke Duct WB
Speed Camera EB	Fixed Speed Camera
Speed Camera NB	Fixed Speed Camera
Speed Camera SB	Fixed Speed Camera
Speed Camera WB	Fixed Speed Camera
Substation	Substation 1
Substation	Substation 2
Substation	Substation 5
Substation	Substation 7
Substation EB	Substation 6
Substation NB	Substation 3
Substation SB	Substation 4
Sump Room	Sump Room
Tolling Gantries SB	Tolling Gantries SB
Tolling Gantry EB	Tolling Gantry EB
Tolling Gantry NB	Tolling Gantry NB
Tolling Gantry WB	Tolling Gantry WB
Vent Stack	Bowen Hills VSO (Federation St)
Vent Stack	Kedron VSO (Lutwyche Rd)
Vent Stack	Toombul VSO (Sandgate Rd)
VMS EB	VMS016

Quick reference quide



(2 of 2)

AirportlinkM7

Site: Transurban QLD

Zone: Airportlink M7

Group	Location
VMS EB	VMS017
VMS NB	VMSA01
VMS NB	VMSA02
VMS NB	VMSA03
VMS NB	VMSA05
VMS NB	VMSA07
VMS SB	VMS010
VMS SB	VMS013
VMS SB	VMS014
VMS SB	VMS015
VMS WB	VMS021
VMS WB	VMS023
	Northern Water Treatment
Water Treatment Plant	Plant
	Southern Water Treatment
Water Treatment Plant	Plant
Water Treatment Plant	



(1 of 2)

Site: Transurban QLD **Zone**: Clem7 Clem7

Group	Location
All Zones	TQ Operations Network
Bore Hole	Bore Hole Monitoring Sites -
Monitoring	Various Locations
Building NB	Northern Vent Outlet
Building SB	CLEM 7 Office
Building SB	HV Building
Building SB	Southern Vent Outlet
Cable Tunnel NB	Cable tunnel NB
Cable Tunnel SB	Cable tunnel SB
CMS NB	CMS031
CMS NB	CMS032
CMS NB	CMS033
CMS NB	CMS034
CMS NB	CMS035
CMS NB	CMS036
CMS NB	CMS041
CMS NB	CMS042
CMS NB	CMS051
CMS NB	CMS055
CMS SB	CMS052
CMS SB	CMS054
CMS SB	CMS056
CMS SB	CMS057
CMS SB	CMS058
CMS SB	CMS059
CMS WB	CMS053

Group	Location
Mainline NB	All NB Carriageway
Mainline NB	XP01 - XP10 NB
Mainline NB	XP10 - XP20 NB
Mainline NB	XP20 - XP30 NB
Mainline NB	XP30 - XP41 NB
Mainline SB	All SB Carriageway
Mainline SB	XP10 - XP01 SB
Mainline SB	XP20 - XP10 SB
Mainline SB	XP30 - XP20 SB
Mainline SB	XP41-XP30 SB
Ramp NB	APL off-ramp
Ramp NB	ICB off-ramp
Ramp NB	ICB/KSD off-ramp
Ramp NB	Ipswich Rd Portal ramp
Ramp NB	Lutwyche Rd off-ramp
Ramp NB	Pacific Mwy Portal ramp NB
Ramp NB	Shafston Ave on-ramp
Ramp SB	APL on-ramp
Ramp SB	ICB EB ramp to Clem7 SB
Ramp SB	ICB WB ramp to Clem7 SB
Ramp SB	Ipswich rd Portal ramp SB
Ramp SB	Lutwyche Rd on-ramp
Ramp SB	Pacific Mwy Portal ramp SB
Ramp SB	Shafston Ave off-ramp
Smoke Duct NB	Smoke Duct NB
Smoke Duct SB	Smoke Duct SB

Group	Location
Speed Camera NB	Speed cameras carriageway
Speed Camera SB	Speed cameras carriageway
Substation NB	Gibbon St Substation
Substation NB	Gregory Tce Substation
Substation NB	Ivory St Substation
Substation NB	Shafston Ave Substation
Substation NB	Sneyd St Substation
Substation NB	Wharf St Substation
Substation NB/SB	Substation 2
Substation NB/SB	Substation 3/LVB/LVA
Substation NB/SB	Substation 4/LVB/LVA
Substation NB/SB	Substation 5/LVB/LVA
Substation NB/SB	Substation 6/LVB/LVA
Substation SB	Jurgen St Substation
Sump Room NB/SB	PS02
Sump Room NB/SB	PS03
Tolling Gantries NB	Northbound Exit Portal
Tolling Gantries NB	Shafston Ave on-ramp NB
Tolling Gantries NB	Tolling Gantries NB
Tolling Gantries SB	Southbound Entry Portal
Tolling Gantries SB	Southbound Exit Portal
Tolling Gantries SB	Tolling Gantries SB
Vent Stack NB	northern VSO
Vent Stack SB	southern VSO
Vent Tunnel	Northern vent tunnel
Vent Tunnel	Southern Vent Tunnel

Quick reference guide



Clem7 Site: Transurban QLD Zone: Clem7

Group	Location
Vent Tunnel NB	Northern vent tunnel
Vent Tunnel SB	Southern vent tunnel
VMS NB	VMS033
VMS NB	VMS034
VMS NB	VMS041
VMS NB	VMS043
VMS NB	VMS051
VMS NB	VMS053
VMS SB	VMS052
VMS SB	VMS054
VMS SB	VMS055
VMS WB	VMS032
VMS WB	VMS042
Water Treatment Plant	Water Treatment Plant
Water Treatment Plant	Water Treatment Plant

(2 of 2)

Quick reference guide



Go Between Bridge

Site: Transurban QLD

Zone: Go Between Bridge

Group	Location
All Zones	TQ Operations Network
Cyclepath	Montague Rd to Coronation Drive
Mainline NB	Montague Rd to Coronation Drive
Mainline SB	Coronation Drive to Montague Rd
Pedestrian Path	Coronation Drive to Montague Rd
Substation	Coronation Dr end
Tech Shelter	Tech Shelter
Tolling Gantry	Montague Rd end

Quick reference guide



Legacy Way

Site: Transurban QLD

Zone: Legacy Way

Group	Location
All Zones	TQ Operations Network
	Bore Hole Monitoring Sites - Various
Bore Hole Monitoring	Locations
Building	Data Room (substation 7000)
Building	Tech Shelter
Building	Traffic Control Room
LUMS Gantry	Inner City Bypass Portal ramp
LUMS Gantry	Western Fwy Portal Ramp
Mainline EB	All EB Carriageway
Mainline EB	XP01 - XP10 EB
Mainline EB	XP10 - XP20 EB
Mainline EB	XP20 - XP30 EB
Mainline EB	XP30 - XP38 EB
Mainline WB	All WB Carriageway
Mainline WB	XP01 - XP10 WB
Mainline WB	XP10 - XP20 WB
Mainline WB	XP20 - XP30 WB
Mainline WB	XP30 - XP38 WB
Ramp EB	Inner City Bypass Portal ramp
Ramp EB	Western Fwy Portal ramp
Ramp WB	Inner City Bypass Portal ramp
Ramp WB	Western Fwy Portal ramp
Speed Camera EB	Speed Cameras Carriageway
Speed Camera WB	Speed Cameras Carriageway
Substation	Substation 1000

Group	Location
Substation	Substation 2000
Substation EB	Substation 6000 HV
Sump Room	Eastern Clean Water Sump
Sump Room	Low Point Sump
Sump Room	Western Clean Water Sump
Tolling Gantry EB	Tolling Gantry EB
Tolling Gantry WB	Tolling Gantry WB
Vent Stack	Eastern VSO EB (substation 2000)
Vent Stack	Western VSO EB (substation 1000)
VMS EB	VMS1001
VMS WB	VMS2001
Water Treatment Plant	Water Treatment Plant (substation 1000)

Quick reference guide



Inner City Bypass

Site: Transurban QLD

Group	Location
All Zones	TQ Operations Network
Building	Normanby Switch Room
LUMS Gantry EB	Gantry 5 / 5A
LUMS Gantry EB	Gantry 7
LUMS Gantry WB	Gantry 6
Mainline EB	Abbottsford Rd off ramp to Breakfast Creek Tunnel
Mainline EB	All EB Carriageway
Mainline EB	Breakfast Creek Tunnel to Kingford Smith Drive
Mainline EB	Clem7 on ramp to Abbottsford Rd off ramp
Mainline EB	Kelvin Grove Road to Landbridge
Mainline EB	Landbridge to RNA Tunnel
Mainline EB	RNA Tunnel Eastbound
Mainline EB	RNA Tunnel to Clem 7 on ramp
Mainline WB	Abbottsford Rd on ramp to Clem 7 off ramp
Mainline WB	All WB Carriageway
Mainline WB	Breakfast Creek Tunnel to Abbottsford Rd on Ramp
Mainline WB	Clem 7 off ramp to RNA Tunnel
Mainline WB	Kingsford Smith Drive to Breakfast Creek Tunnel
Mainline WB	Landbridge to Kelvin Grove Rd
Mainline WB	RNA Tunnel to Landbridge
Mainline WB	RNA Tunnel Westbound
Ramp EB	Abbottsford Rd off-ramp
Ramp EB	Clem 7 off-amp
Ramp EB	Clem 7 on-ramp
Ramp EB	Gilchrist Ave off-ramp
Ramp EB	Lutwyche Rd / APL off-ramp

Zone: Inner City Bypass

Group	Location
Ramp EB	Sandgate Rd on-ramp
Ramp EB	Victoria Park off/on-ramp
Ramp WB	Abbottsford Rd on-ramp
Ramp WB	APL / Clem 7 / Lutwyche Rd on-ramp
Ramp WB	Argyle Rd off-ramp
Ramp WB	Bowen Bridge Rd / Busway on-ramp
Ramp WB	Clem 7 off-ramp
Ramp WB	Kelvin Grove Rd off-ramp
Ramp WB	QR Train Washbay off/on-ramp
Substation	Breakfast Creek Substation
Substation	ICB East Substation
Substation	RNA West Substation
VMS EB	VMS5001
VMS EB	VMS7001
VMS EB	VMS9001
VMS WB	VMS on KSD
VMS WB	VMS2001
VMS WB	VMS8001

Quick reference guide



Gateway Motorway

Site: Transurban QLD

Zone: Gateway Motorway

(1 of 2)

Group	Location	Group	Location	Group	Location
All Zones	TQ Operations Network	LUMS Gantries SB	GS06 / GN32	Mainline NB	Old Cleveland Rd to Wynnum Rd
Advertising Signs SB	OQ-0143N Tradecoast Eagle Farm	LUMS Gantries SB	GS10	Mainline NB	Pacific Mwy to Miles Platting Rd
Advertising Signs SB	OQ-0144S Tradecoast Eagle Farm	LUMS Gantries SB	GS14	Mainline NB	Prebble St to Mt Gravatt-Capalaba Rd
Bridge NB	Sir Leo Hielscher Bridge	LUMS Gantries SB	GS15 - Sir Leo Heilscher Bridge	Mainline NB	Wynnum Rd to Lytton Rd
Bridge SB	Sir Leo Hielscher Bridge	LUMS Gantries SB	GS16 - Sir Leo Heilscher Bridge	Mainline SB	All SB Carriageway
Buildings SB	Customer Service Centre - Murarrie	LUMS Gantries SB	GS17 - Sir Leo Heilscher Bridge	Mainline SB	Kingsford Smith Dr to Lytton Rd
HVIS Bay SB	Heavy Vehicle Inforcement Bay	LUMS Gantries SB	GS18 - Sir Leo Heilscher Bridge	Mainline SB	Lytton Rd to Wynnum Rd
LUMS Gantries NB	GN02 / GS39	LUMS Gantries SB	GS19 / GN20	Mainline SB	Miles Platting Rd to Pacific Mwy
LUMS Gantries NB	GN03 / GS38	LUMS Gantries SB	GS20 / GN21	Mainline SB	Moreton Dr to Kingsford Smith Dr
LUMS Gantries NB	GN04 / GS37	LUMS Gantries SB	GS21	Mainline SB	Mt Gravatt-Capalaba Rd to Prebble St
LUMS Gantries NB	GN05 / GS36	LUMS Gantries SB	GS24 / GN16		Old Cleveland Rd to Mt Gravatt-
LUMS Gantries NB	GN06 / GS35	LUMS Gantries SB	GS25 / GN15	Mainline SB	Capalaba Rd
LUMS Gantries NB	GN08	LUMS Gantries SB	GS26 / GN14	Mainline SB	Prebble St to Miles Platting Rd
LUMS Gantries NB	GN14 / GS29	LUMS Gantries SB	GS27 / GN13	Mainline SB	TQ Boundary to Moreton Dr
LUMS Gantries NB	GN17 / GS 22	LUMS Gantries SB	GS30 / GN12	Mainline SB	Wynnum Rd to Old Cleveland Rd
LUMS Gantries NB	GN19	LUMS Gantries SB	GS31 / GN11	Ramp NB	Kingsford Smith Dr off-ramp
LUMS Gantries NB	GN23 - Sir Leo Heilscher Bridge	LUMS Gantries SB	GS32 / GN10	Ramp NB	Lytton Rd on-ramp
LUMS Gantries NB	GN24 - Sir Leo Heilscher Bridge	LUMS Gantries SB	GS33 / GN09	Ramp NB	Miles Platting Rd off-ramp
LUMS Gantries NB	GN25 - Sir Leo Heilscher Bridge	LUMS Gantries SB	GS34	Ramp NB	Miles Platting Rd on-ramp
LUMS Gantries NB	GN26 - Sir Leo Heilscher Bridge	Mainline NB	All NB Carriageway	Ramp NB	Moreton Dr off-ramp
LUMS Gantries NB	GN27 / GS12	Mainline NB	Kingsford Smith Dr to Moreton Dr	Ramp NB	Moreton Dr on-ramp
LUMS Gantries NB	GN28 / GS11	Mainline NB	Lytton Rd to Kingsford Smith Dr	Ramp NB	Mt Gravatt-Capalaba Rd off-ramp
LUMS Gantries NB	GN29	Mainline NB	Miles Platting Rd to Prebble St	Ramp NB	Mt Gravatt-Capalaba Rd on-ramp
LUMS Gantries NB	GN30 / GS08	Mainline NB	Moreton Dr to TQ Boundary	Ramp NB	Old Cleveland Rd off-ramp
LUMS Gantries NB	GN33		Mt Gravatt-Capalaba Rd to Old Cleveland	Ramp NB	Old Cleveland Rd on-ramp
LUMS Gantries SB	GS05	Mainline NB	Rd	Ramp NB	Pacific Mwy on-ramp

Quick reference guide



Gateway Motorway

Site: Transurban QLD

Zone: Gateway Motorway

(2 of 2)

Group	Location
Ramp NB	Port of Brisbane Mwy off-ramp
Ramp NB	Port of Brisbane Mwy on-ramp
Ramp NB	Southern Cross Way off-ramp
Ramp NB	Southern Cross Way on-ramp
Ramp NB	Wynnum Rd off-ramp
Ramp NB	Wynnum Rd on-ramp
Ramp SB	Kingsford Smith Drive on-ramp
Ramp SB	Lytton Rd off-ramp
Ramp SB	Miles Platting Rd off-ramp
Ramp SB	Miles Platting Rd on-ramp
Ramp SB	Moreton Dr off-ramp
Ramp SB	Moreton Dr on-ramp
Ramp SB	Mt Gravatt-Capalaba Rd off-ramp
Ramp SB	Mt Gravatt-Capalaba Rd on-ramp
Ramp SB	Old Cleveland Rd off-ramp
Ramp SB	Old Cleveland Rd on-ramp
Ramp SB	Pacific Mwy off-ramp
Ramp SB	Port of Brisbane Mwy off-ramp
Ramp SB	Port of Brisbane Mwy on-ramp
Ramp SB	Southern Cross Way off-ramp
Ramp SB	Southern Cross Way on-ramp
Ramp SB	Wynnum Rd off-ramp
Ramp SB	Wynnum Rd on-ramp
Roadside NB	All NB Carriageway
Roadside NB	Kingsford Smith Dr to Moreton Dr
Roadside NB	Lytton Rd to Kingsford Smith Dr

Group	Location
Roadside NB	Miles Platting Rd to Prebble St
Roadside NB	Moreton Dr to TQ Boundary
	Mt Gravatt-Capalaba Rd to Old
Roadside NB	Cleveland Rd
Roadside NB	Old Cleveland Rd to Wynnum Rd
Roadside NB	Pacific Mwy to Miles Platting Rd
	Prebble St to Mt Gravatt-Capalaba
Roadside NB	Rd
Roadside NB	Wynnum Rd to Lytton Rd
Roadside SB	All SB Carriageway
Roadside SB	Kingsford Smith Dr to Lytton Rd
Roadside SB	Lytton Rd to Wynnum Rd
Roadside SB	Miles Platting Rd to Pacific Mwy
Roadside SB	Moreton Dr to Kingsford Smith Dr
	Mt Gravatt-Capalaba Rd to Prebble
Roadside SB	St
	Old Cleveland Rd to Mt Gravatt-
Roadside SB	Capalaba Rd
Roadside SB	Prebble St to Miles Platting Rd
Roadside SB	TQ Boundary to Moreton Dr
Roadside SB	Wynnum Rd to Old Cleveland Rd
Sediment Basin NB	Gateway Motorway NB
Sediment Basin SB	Gateway Motorway SB
Site Compound NB	Site Compound Gate 4 Compound
	Site Compound Mt Gravatt-
Site Compound NB	Capalaba Rd

Group	Location
Site Compound SB	Site Compound Old Cleveland Rd
Tech Shelter NB	Curtin Ave E - Generator
	Murarrie Tech Shelter -
Tech Shelter NB	Administration Drive
Tolling Gantries NB	NB Tolling Gantry
Tolling Gantries SB	SB Tolling Gantry
Travel Time Sign NB	EVMS-GWM-005 NB
Travel Time Sign NB	EVMS-GWS-030 NB
Travel Time Sign SB	EVMS-GWN-003 SB
VMS NB	VMS-GWN-020 N/B
VMS NB	VMS-GWN-025 N/B
VMS NB	VMS-GWS-005 N/B
VMS NB	VMS-GWS-015 N/B
VMS NB	VMS-GWS-020 N/B
VMS NB	VMS-GWS-040 N/B
VMS SB	VMS-GWM-010 S/B
VMS SB	VMS-GWN-001 S/B
VMS SB	VMS-GWN-002 S/B
VMS SB	VMS-GWS-010 S/B
VMS SB	VMS-GWS-025 S/B



Gateway Motorway Extension

Site: Transurban QLD

Zone: Gateway Ext Motorway

Group	Location
All Zones	TQ Operations Network
Advertising Signs NB	OQ-0075N Stretton
Advertising Signs NB	OQ-0076S Stretton
Advertising Signs SB	OQ-0044S Wally Tate Park, Kuraby
Advertising Signs SB	OQ-0045N Wally Tate Park, Kuraby
Mainline NB	All NB Carriageway
Mainline NB	Compton Rd to Logan Rd NB
Mainline NB	Illaweena St to Compton Rd NB
Mainline NB	Logan Rd to Pacific Mwy
Mainline SB	All SB Carriageway
Mainline SB	Compton Rd to Illaweena St
Mainline SB	Logan Rd to Compton Rd
Mainline SB	Pacific Mwy to Logan Rd
Ramp NB	Beaudesert Rd SB ramp to Gateway Extension NB
Ramp NB	Compton Rd off-ramp
Ramp NB	Gateway Extension NB off-ramp to Illaweena St
Ramp NB	Logan Rd off-ramp
Ramp NB	Persse Rd on-ramp
Ramp SB	Compton Rd off-ramp
Ramp SB	Comptron Rd on-ramp
Ramp SB	Gateway Extension SB off-ramp EB
Ramp SB	Gateway Extension SB off-ramp WB
Ramp SB	Logan Rd off-ramp
Ramp SB	Logan Rd on-ramp
Roadside NB	All NB Carriageway
Roadside NB	Compton Rd to Logan Rd

Group	Location
Roadside NB	Illaweena St to Compton Rd
Roadside NB	Logan Rd to Pacific Mwy
Roadside SB	All SB Carriageway
Roadside SB	Compton Rd to Illaweena St
Roadside SB	Logan Rd to Compton Rd
Roadside SB	Pacific Mwy to Logan Rd
Sediment Basin NB	Gateway Extension
Sediment Basin SB	Gateway Extension
Site Compound NB	Site Compound Kuraby
Site Compound SB	Site Compound Stretton
Tech Shelter SB	Kuraby Tech Shelter
Telco Tower NB	4216 Kuraby North Kuraby
Telco Tower NB	4245 Stretton West
Telco Tower SB	4771 Stretton South
Telco Tower SB	4923 Runcorn North
Tolling Gantries NB	Compton Rd Ramp
Tolling Gantries NB	Kuraby Mainline NB
Tolling Gantries SB	Compton Rd Ramp
Tolling Gantries SB	Kuraby Mainline
VMS NB	EN03760VMS01
VMS NB	EN08615VMS01
VMS SB	ES03360VMS01
VMS SB	ES08380VMS01

Quick reference guide



Logan Motorway

Site: Transurban QLD

Zone: Logan Motorway

(1 of 2)

All Zones All Zones Advertising Signs EB Advertising Signs EB OQ-0029E Heathwood Advertising Signs EB OQ-0030S Heathwood Advertising Signs EB OQ-0031E Woogaroo St Advertising Signs EB OQ-0077E Tanah Merah Advertising Signs EB OQ-0078W Tanah Merah Advertising Signs WB OQ-0052W Marsden Advertising Signs WB OQ-0053E Marsden Advertising Signs WB OQ-0101W Larapinta Advertising Signs WB OQ-0102E Larapinta Mainline EB Beaudesert Rd to Wembley Rd Mainline EB Boundary Rd to Centenary Hwy Mainline EB Drews Rd to TQ Boundary Mainline EB Formation St to Boundary Rd Mainline EB Kingston Rd to Loganlea Rd Mainline EB Paradise Rd to Beaudesert Rd Mainline EB Stapylton Rd to Paradise Rd Mainline EB Third Ave to Kingston Rd Mainline EB TQ Boundary to Formation St	O	•	01101 110
Advertising Signs EB Advertising Signs EB OQ-0030S Heathwood Advertising Signs EB OQ-0031E Woogaroo St Advertising Signs EB OQ-0077E Tanah Merah Advertising Signs EB OQ-0078W Tanah Merah Advertising Signs WB OQ-0052W Marsden Advertising Signs WB OQ-0053E Marsden Advertising Signs WB OQ-0101W Larapinta Advertising Signs WB OQ-0102E Larapinta Mainline EB Beaudesert Rd to Wembley Rd Mainline EB Boundary Rd to Centenary Hwy Mainline EB Centenary Hwy to Woogaroo St Mainline EB Drews Rd to TQ Boundary Mainline EB Kingston Rd to Loganlea Rd Mainline EB Loganlea Rd to Drews Rd Mainline EB Stapylton Rd to Paradise Rd Mainline EB Third Ave to Kingston Rd Mainline EB TQ Boundary to Formation St	Group	Location	
Advertising Signs EB OQ-0030S Heathwood Advertising Signs EB OQ-0077E Tanah Merah Advertising Signs EB OQ-0078W Tanah Merah Advertising Signs WB OQ-0052W Marsden Advertising Signs WB OQ-0053E Marsden Advertising Signs WB OQ-0101W Larapinta Advertising Signs WB OQ-0102E Larapinta Advertising Signs WB Mainline EB Beaudesert Rd to Wembley Rd Mainline EB Boundary Rd to Centenary Hwy Mainline EB Centenary Hwy to Woogaroo St Mainline EB Drews Rd to TQ Boundary Mainline EB Kingston Rd to Loganlea Rd Mainline EB Carriageway Mainline EB Centenary Hwy to Woogaroo St Mainline EB Centenary Hwy to Woogaroo St Mainline EB Centenary Hwy to Boundary Mainline EB Formation St to Boundary Mainline EB Kingston Rd to Drews Rd Mainline EB Carriageway Mainline EB Centenary Hwy to Woogaroo St Mainline EB Tormation St to Boundary Mainline EB Coganlea Rd to Drews Rd Mainline EB Tale Ave to Kingston Rd Mainline EB To Boundary to Formation St	All Zones	TQ Operations Network	
Advertising Signs EB Advertising Signs EB OQ-0077E Tanah Merah Advertising Signs EB OQ-0078W Tanah Merah Advertising Signs WB OQ-0052W Marsden Advertising Signs WB OQ-0053E Marsden Advertising Signs WB OQ-0101W Larapinta Advertising Signs WB Advertising Signs WB OQ-0102E Larapinta Advertising Signs WB Mainline EB Beaudesert Rd to Wembley Rd Mainline EB Boundary Rd to Centenary Hwy Mainline EB Centenary Hwy to Woogaroo St Mainline EB Drews Rd to TQ Boundary Mainline EB Kingston Rd to Loganlea Rd Mainline EB Carriageway Mainline EB Centenary Hwy to Woogaroo St Mainline EB Centenary Hwy to Woogaroo St Mainline EB Centenary Hwy to Boundary Mainline EB Centenary Hwy to Bound	Advertising Signs EB	OQ-0029E He	athwood
Advertising Signs EB Advertising Signs EB OQ-0078W Tanah Merah OQ-0052W Marsden Advertising Signs WB OQ-0053E Marsden Advertising Signs WB OQ-0101W Larapinta Advertising Signs WB OQ-0102E Larapinta Mainline EB All EB Carriageway Mainline EB Beaudesert Rd to Wembley Rd Mainline EB Boundary Rd to Centenary Hwy Mainline EB Centenary Hwy to Woogaroo St Mainline EB Drews Rd to TQ Boundary Mainline EB Kingston Rd to Loganlea Rd Mainline EB Mainline EB Carriageway Mainline EB Centenary Hwy to Woogaroo St Mainline EB Centenary Hwy to Woogaroo St Mainline EB Centenary Hwy to Woogaroo St Mainline EB Formation St to Boundary Rd Mainline EB Kingston Rd to Loganlea Rd Mainline EB Paradise Rd to Beaudesert Rd Mainline EB Tall EB Stapylton Rd to Paradise Rd Third Ave to Kingston Rd Mainline EB TQ Boundary to Formation St	Advertising Signs EB	OQ-0030S He	athwood
Advertising Signs WB Advertising Signs WB OQ-0052W Marsden Advertising Signs WB OQ-0053E Marsden Advertising Signs WB OQ-0101W Larapinta Advertising Signs WB OQ-0102E Larapinta Mainline EB All EB Carriageway Mainline EB Beaudesert Rd to Wembley Rd Mainline EB Boundary Rd to Centenary Hwy Mainline EB Centenary Hwy to Woogaroo St Mainline EB Drews Rd to TQ Boundary Mainline EB Kingston Rd to Loganlea Rd Mainline EB Loganlea Rd to Drews Rd Mainline EB Paradise Rd to Beaudesert Rd Mainline EB Stapylton Rd to Paradise Rd Mainline EB TO Boundary to Formation St	Advertising Signs EB	OQ-0031E Wo	ogaroo St
Advertising Signs WB OQ-0052W Marsden Advertising Signs WB OQ-0053E Marsden Advertising Signs WB OQ-0101W Larapinta Advertising Signs WB OQ-0102E Larapinta Mainline EB All EB Carriageway Mainline EB Beaudesert Rd to Wembley Rd Mainline EB Boundary Rd to Centenary Hwy Mainline EB Centenary Hwy to Woogaroo St Mainline EB Drews Rd to TQ Boundary Mainline EB Formation St to Boundary Rd Mainline EB Kingston Rd to Loganlea Rd Mainline EB Loganlea Rd to Drews Rd Mainline EB Paradise Rd to Beaudesert Rd Mainline EB Stapylton Rd to Paradise Rd Mainline EB Third Ave to Kingston Rd Mainline EB TQ Boundary to Formation St	Advertising Signs EB	OQ-0077E Tar	nah Merah
Advertising Signs WB Advertising Signs WB OQ-0101W Larapinta Advertising Signs WB OQ-0102E Larapinta Mainline EB All EB Carriageway Mainline EB Beaudesert Rd to Wembley Rd Mainline EB Boundary Rd to Centenary Hwy Mainline EB Centenary Hwy to Woogaroo St Mainline EB Drews Rd to TQ Boundary Mainline EB Kingston Rd to Loganlea Rd Mainline EB Mainline EB Paradise Rd to Beaudesert Rd Mainline EB Stapylton Rd to Paradise Rd Mainline EB Third Ave to Kingston Rd Mainline EB TQ Boundary to Formation St	Advertising Signs EB	OQ-0078W Ta	ınah Merah
Advertising Signs WB OQ-0101W Larapinta Advertising Signs WB OQ-0102E Larapinta Mainline EB All EB Carriageway Mainline EB Beaudesert Rd to Wembley Rd Mainline EB Boundary Rd to Centenary Hwy Mainline EB Centenary Hwy to Woogaroo St Mainline EB Drews Rd to TQ Boundary Mainline EB Formation St to Boundary Rd Mainline EB Kingston Rd to Loganlea Rd Mainline EB Loganlea Rd to Drews Rd Mainline EB Paradise Rd to Beaudesert Rd Mainline EB Stapylton Rd to Paradise Rd Mainline EB Third Ave to Kingston Rd Mainline EB TQ Boundary to Formation St	Advertising Signs WB	OQ-0052W M	arsden
Advertising Signs WB Mainline EB Mainline EB Mainline EB Beaudesert Rd to Wembley Rd Mainline EB Boundary Rd to Centenary Hwy Mainline EB Centenary Hwy to Woogaroo St Mainline EB Drews Rd to TQ Boundary Mainline EB Formation St to Boundary Rd Mainline EB Kingston Rd to Loganlea Rd Mainline EB Paradise Rd to Drews Rd Mainline EB Paradise Rd to Beaudesert Rd Mainline EB Stapylton Rd to Paradise Rd Mainline EB Third Ave to Kingston Rd Mainline EB TQ Boundary to Formation St	Advertising Signs WB	OQ-0053E Ma	arsden
Mainline EB Mainline EB Beaudesert Rd to Wembley Rd Mainline EB Boundary Rd to Centenary Hwy Mainline EB Centenary Hwy to Woogaroo St Mainline EB Drews Rd to TQ Boundary Mainline EB Kingston Rd to Loganlea Rd Mainline EB Loganlea Rd to Drews Rd Mainline EB Paradise Rd to Beaudesert Rd Mainline EB Stapylton Rd to Paradise Rd Mainline EB Third Ave to Kingston Rd Mainline EB TQ Boundary to Formation St	Advertising Signs WB	OQ-0101W La	ırapinta
Mainline EB Beaudesert Rd to Wembley Rd Mainline EB Boundary Rd to Centenary Hwy Mainline EB Centenary Hwy to Woogaroo St Mainline EB Drews Rd to TQ Boundary Mainline EB Formation St to Boundary Rd Mainline EB Kingston Rd to Loganlea Rd Mainline EB Loganlea Rd to Drews Rd Mainline EB Paradise Rd to Beaudesert Rd Mainline EB Stapylton Rd to Paradise Rd Mainline EB Third Ave to Kingston Rd Mainline EB TQ Boundary to Formation St	Advertising Signs WB	OQ-0102E Lar	apinta
Mainline EB Boundary Rd to Centenary Hwy Mainline EB Centenary Hwy to Woogaroo St Mainline EB Drews Rd to TQ Boundary Mainline EB Formation St to Boundary Rd Mainline EB Kingston Rd to Loganlea Rd Mainline EB Loganlea Rd to Drews Rd Mainline EB Paradise Rd to Beaudesert Rd Mainline EB Stapylton Rd to Paradise Rd Mainline EB Third Ave to Kingston Rd Mainline EB TQ Boundary to Formation St	Mainline EB	All EB Carriage	eway
Mainline EB Centenary Hwy to Woogaroo St Mainline EB Drews Rd to TQ Boundary Mainline EB Formation St to Boundary Rd Mainline EB Kingston Rd to Loganlea Rd Loganlea Rd to Drews Rd Mainline EB Paradise Rd to Beaudesert Rd Mainline EB Stapylton Rd to Paradise Rd Mainline EB Third Ave to Kingston Rd Mainline EB TQ Boundary to Formation St	Mainline EB	Beaudesert Ro	d to Wembley Rd
Mainline EB Drews Rd to TQ Boundary Mainline EB Formation St to Boundary Rd Mainline EB Kingston Rd to Loganlea Rd Mainline EB Loganlea Rd to Drews Rd Mainline EB Paradise Rd to Beaudesert Rd Mainline EB Stapylton Rd to Paradise Rd Mainline EB Third Ave to Kingston Rd Mainline EB TQ Boundary to Formation St	Mainline EB	Boundary Rd to Centenary Hwy	
Mainline EB Formation St to Boundary Rd Mainline EB Kingston Rd to Loganlea Rd Mainline EB Loganlea Rd to Drews Rd Mainline EB Paradise Rd to Beaudesert Rd Mainline EB Stapylton Rd to Paradise Rd Mainline EB Third Ave to Kingston Rd Mainline EB TQ Boundary to Formation St	Mainline EB	Centenary Hwy to Woogaroo St	
Mainline EB Kingston Rd to Loganlea Rd Mainline EB Loganlea Rd to Drews Rd Mainline EB Paradise Rd to Beaudesert Rd Mainline EB Stapylton Rd to Paradise Rd Mainline EB Third Ave to Kingston Rd Mainline EB TQ Boundary to Formation St	Mainline EB	Drews Rd to TQ Boundary	
Mainline EB Loganlea Rd to Drews Rd Mainline EB Paradise Rd to Beaudesert Rd Mainline EB Stapylton Rd to Paradise Rd Mainline EB Third Ave to Kingston Rd Mainline EB TQ Boundary to Formation St	Mainline EB	Formation St to Boundary Rd	
Mainline EB Paradise Rd to Beaudesert Rd Mainline EB Stapylton Rd to Paradise Rd Mainline EB Third Ave to Kingston Rd Mainline EB TQ Boundary to Formation St	Mainline EB	Kingston Rd to	o Loganlea Rd
Mainline EB Stapylton Rd to Paradise Rd Mainline EB Third Ave to Kingston Rd Mainline EB TQ Boundary to Formation St	Mainline EB	Loganlea Rd to	o Drews Rd
Mainline EB Third Ave to Kingston Rd Mainline EB TQ Boundary to Formation St	Mainline EB	Paradise Rd to	Beaudesert Rd
Mainline EB TQ Boundary to Formation St	Mainline EB	Stapylton Rd t	to Paradise Rd
	Mainline EB	Third Ave to K	ingston Rd
	Mainline EB	TQ Boundary	to Formation St
Mainline EB Wembley Rd to Third Ave	Mainline EB	Wembley Rd to Third Ave	
Mainline EB Woogaroo St to Stapylton Rd	Mainline EB	Woogaroo St to Stapylton Rd	
Mainline WB All WB Carriageway	Mainline WB	All WB Carriag	geway
Mainline WB Beaudesert Rd to Paradise Rd	Mainline WB	Beaudesert Ro	d to Paradise Rd

Group	Location
Mainline WB	Centenary Hwy to Formation St
Mainline WB	Drews Rd to Loganlea Rd
Mainline WB	Formation St to TQ Boundary
Mainline WB	Kingston Rd to Third Ave
Mainline WB	Loganlea Rd to Kingston Rd
Mainline WB	Paradise Rd to Stapylton Rd
Mainline WB	Stapylton Rd to Woogaroo St
Mainline WB	Third Ave to Wembley Rd
Mainline WB	TQ Boundary to Drews Rd
Mainline WB	Wembley Rd to Beaudesert Rd
Mainline WB	Woogaroo St to Centenary Hwy
ODOM off-ramp WB	Woogaroo St
ODOM on-ramp WB	Woogaroo St
Ramp EB	Beaudesert Rd EB on-ramp
Ramp EB	Beaudesert Rd NB off-ramp
	Beaudesert Rd SB ramp to
Ramp EB	Gateway Extension NB
Ramp EB	Boundary Rd on-ramp
Ramp EB	Centenary Hwy NB on-ramp
Ramp EB	Centenary Hwy SB off-ramp
Ramp EB	Centenary Hwy SB on-ramp
Ramp EB	Drews Rd / Service Rd off-ramp
Ramp EB	Drews Rd / Service Rd on-ramp
Ramp EB	Formation St off-ramp
Ramp EB	Gateway Extension off-ramp
Ramp EB	Gateway Extension on-ramp

3	
Group	Location
Ramp EB	Jutland St off-ramp
Ramp EB	Jutland St on-ramp
Ramp EB	Logan Mway Service rd ramp
Ramp EB	Mt Lindesay Hwy SB on-ramp
Ramp EB	Mt Linedesay Hwy EB on-ramp
Ramp EB	Mt Linedesay Hwy SB off-ramp
Ramp EB	Paradise Rd off-ramp
Ramp EB	Paradise Rd on-ramp
Ramp EB	Stapylton Rd off-ramp
Ramp EB	Stapylton Rd on-ramp
Ramp EB	University Dr off-ramp
Ramp EB	University Dr on-ramp
Ramp EB	Wembley Rd off-ramp
Ramp EB	Wembley Rd on-ramp
Ramp WB	Beaudesert Rd off-ramp
Ramp WB	Beaudesert Rd on-ramp
Ramp WB	Boundary Rd off-ramp
Ramp WB	Centenary Hwy off-ramp
Ramp WB	Centenary Hwy on-rmap
Ramp WB	Drews Rd off-ramp
Ramp WB	Drews Rd on-ramp
Ramp WB	Formation St on-ramp
Ramp WB	Gateway Extension off-ramp
Ramp WB	Gateway Extension on-ramp
Ramp WB	Loganlea Rd off-ramp
Ramp WB	Loganlea Rd on-ramp

Quick reference guide



Logan Motorway

Site: Transurban QLD

Zone: Logan Motorway

(2	of	2)
(OI	~)

Group	Location
Ramp WB	Mt Lindesay Hwy off-ramp
Ramp WB	Mt Lindesay Hwy on-ramp
Ramp WB	Paradise Rd off-ramp
Ramp WB	Paradise Rd on-ramp
Ramp WB	Stapylton Rd off-ramp
Ramp WB	Stapylton Rd on-ramp
Ramp WB	Station Rd off-ramp
Ramp WB	Station Rd on-ramp
Ramp WB	Wembley Rd off-ramp
Ramp WB	Wembley Rd on-ramp
Roadside EB	Beaudesert Rd to Wembley Rd
Roadside EB	Boundary Rd to Centenary Hwy
Roadside EB	Centenary Hwy to Woogaroo St
Roadside EB	Drews Rd to TQ Boundary
Roadside EB	Formation St to Boundary Rd
Roadside EB	Kingston Rd to Loganlea Rd
Roadside EB	Loganlea Rd to Drews Rd
Roadside EB	Paradise Rd to Beaudesert Rd
Roadside EB	Stapylton Rd to Paradise Rd
Roadside EB	Third Ave to Kingston Rd
Roadside EB	Wembley Rd to Third Ave
Roadside EB	Woogaroo St to Stapylton Rd
Roadside WB	All WB Carriageway
Roadside WB	Beaudesert Rd to Paradise Rd
Roadside WB	Centenary Hwy to Formation St
Roadside WB	Drews Rd to Loganlea Rd

Group	Location
Roadside WB	
	Formation St to TQ Boundary
Roadside WB	Kingston Rd to Third Ave
Roadside WB	Loganlea Rd to Kingston Rd
Roadside WB	Paradise Rd to Stapylton Rd
Roadside WB	Stapylton Rd to Woogaroo St
Roadside WB	Third Ave to Wembley Rd
Roadside WB	TQ Boundary to Drews Rd
Roadside WB	Wembley Rd to Beaudesert Rd
Roadside WB	Woogaroo St to Centenary Hwy
Sediment Basins EB	Logan Motorway
Sediment Basins WB	Logan Motorway
Site Compound EB	Berrinba
Site Compound EB	Heathwood
Site Compound WB	Heathwood
Site Compound WB	Loganlea Rd
	Larapinta (Paradise Rd On Ramp)
Tech Shelter EB	Tech Shelter
Tech Shelter EB	Loganlea Tech Shelter
Tech Shelter WB	Heathwood Tech Shelter
	Larapinta (Paradise Rd off ramp)
Tech Shelter WB	Tech Shelter
Telco Tower EB	4240 Carole Park
Telco Tower EB	4488 Parkinson
Telco Tower EB	4598 Meadowbrook
Telco Tower EB	4925 Tanah Merah Central
Telco Tower WB	4211 Ellen Grove

Group	Location
Telco Tower WB	4585 Larapinta
Telco Tower WB	4772 Berrinba
Telco Tower WB	4796 Heathwood
Tolling Gantries EB	Loganlea Mainline
Tolling Gantries EB	Loganlea off-ramp
Tolling Gantries EB	Paradise Rd on-ramp
Tolling Gantries EB	Stapylton Rd on-ramp
Tolling Gantries WB	Heathwood Mainline
Tolling Gantries WB	Loganlea on-ramp
Tolling Gantries WB	Paradise Rd off-ramp
Tolling Gantries WB	Stapylton Rd off-ramp
Tolling Point EB	BP Larapinta Service Centre
VMS EB	LE11450VMS01
VMS EB	LE16450VMS01
VMS WB	LW11730VMS02
VMS WB	LW18900VMS01
VMS WB	LW23610VMS01
X Tolling Gantries EB	Heathwood Mainline
X Tolling Gantries EB	Loganlea Mainline
X Tolling Gantries WB	Heathwood Mainline
X Tolling Gantries WB	Loganlea Mainline



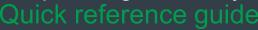


Cross City Tunnel

Site: Transurban NSW Business

Zone: CCT

Group	Location
Buildings	Fire Pump Room East
Buildings	Fire Pump Room West
Buildings	Motorway Control Centre (MCC)
Buildings	Substations
Buildings	Water Treatment Plant (WTP)
Eastbound	EB Carriageway and Ramps
Motorway Tunnel Closure	Various Locations (Closure)
Off-Motorway Locations	Off-Motorway Assets
Tolling	Tolling Gantry & Tech Shelter/Room
Ventilation	CCT Ventilation Stack (Darling Harbour)
Ventilation	Crossover Ventilation Station (CVS)
	Ventilation Tunnel BVS to EVS and to base of
Ventilation	Stack
Ventilation	Ventilation Tunnel CVS area to BVS
Westbound	WB Carriageway and Ramps



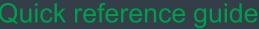


Eastern Distributor

Site: Transurban NSW Business

Zone: ED

Group	Location
Buildings	Motorway Control Centre (MCC)
Buildings	Service Buildings
Motorway Tunnel Closure	Various Locations (Closure)
Northbound	NB Dacey Todman tunnel, Parkway & Ramps
Northbound	NB Main Tunnel & Ramps
Northbound	NB Main Tunnel exit to Landbridge area & Ramps
Off-Motorway Locations	Off-Motorway Assets
Pump Stations	Pump Stations
Southbound	Landbridge to main tunnel entrance & Ramps
Southbound	SB Main Tunnel & Ramps
Southbound	SB Parkway, Dacey Todman Tunnel & Ramps
Tolling	Tolling Gantry & Tech Shelter/Room





Hills M2 Site: Transurban NSW Business

Group	Location
Buildings	Eastern Portal Building
Buildings	Motorway Control Centre (MCC)
Buildings	Western Portal Building
Eastbound	EB Abbott Road to Pennant Hills
Eastbound	EB Norfolk Tunnel
Eastbound	EB Norfolk Tunnel to Lane Cove Tunnel
Eastbound	EB Pennant Hills to Norfolk Tunnel
Norfolk Tunnel Closure	Various Locations (Closure)
Off-Motorway Locations	Off-Motorway Assets
Tolling	Tolling Gantry & Tech Shelter/Rooms
Westbound	WB Lane Cove Tunnel to Norfolk Tunnel
Westbound	WB Norfolk Tunnel
Westbound	WB Norfolk Tunnel to Pennant Hills
Westbound	WB Pennant Hills to Abbott Road

Zone: M2



Quick reference guide

Lane Cove Tunnel Site: Transurban NSW Business Zone: LCT

Group	Location
Buildings	Marden Street Depot
Buildings	Motorway Control Centre (Sirius Road)
Buildings	Substations
Buildings	Water Treatment Plant (Mowbray Road)
Eastbound	EB Carriageway and Ramps
Motorway Tunnel Closure	Various Locations (Closure)
MRE Ramps	MRE ramps and road side areas
Off-Motorway Locations	Off-Motorway Assets
	Tolling Gantry & Tech Shelter/Room Tolling Gantry & Tech Shelter/Rooms including MRE
Tolling	ramp tolling
Ventilation & Pump Stations	Main Sump
Ventilation & Pump Stations	Marden St ventilation Tunnel
	Sirius Rd and Western Ventilation Tunnels
Ventilation & Pump Stations	and sumps
Westbound	WB Carriageway and Ramps



M5 South West Site: Transurban	NSVV	Business
--------------------------------	------	----------

Location
Motorway Control Centre (MCC) Hammondville
Other Office Buildings Hammondville
EB Beech Rd to Hammondville Office/Main toll plaza
EB Campbelltown Rd to Beech Rd (M7 merge)
EB Fairford Rd to King Georges Rd
EB Hammondville office to Fairford Rd
Off-Motorway Assets
Tolling Gantry & Tech Shelter/Room including DRS site
WB Beech rd to Campbelltown Rd
WB Fairford Rd to Hammondville office/Main toll plaza
WB Hammondville office to Beech Rd/M7 off ramp
WB King Georges Rd to Fairford Rd

Zone: M5SW

Quick reference guide



NorthConnex

Site: NorthConnex

Zone: All Zones

(1 of 2)

_	
Group	Location
All	All Locations
Northern	All Northbound
Northern	M1 NB - NCX Off Ramp (M110 Dive)
Northern	M1 SB - NCX On Ramp (M120 Dive)
Northern	M1 to PHR NB
Northern	M1 to PHR SB
Northern	Northern Buildings - Fire Pump Room
Northern	Northern Buildings - Substation 07 (SS07)
Northern Surface / Compound	Northern Surface - Kenley Park
Northern Surface / Compound	Northern Surface - PHR NB
	Northern Surface - PHR NB Off Ramp
Northern Surface / Compound	(M1P0)
Northern Surface / Compound	Northern Surface - PHR SB
	Northern Surface - PHR SB Off Ramp
Northern Surface / Compound	(M1Q0)
Southern	All Southbound
Southern	CTSS - Carlingford TSS
Southern	High Voltage Substation (HS01)
Southern	M2 East Bound - NCX On Ramp
Southern	M2 West Bound - NCX Off Ramp
Southern	MCC - M2-M7 Fibre
Southern	Shared Path (Cycleway)
Southern	Southern - PHR Off Ramp M2 EB
Southern	Southern - PHR On Ramp to M2 WB
Southern	Southern Buildings - Substation 01 (SS01)
Southern	Water Treatment Plant (WTP)
	,

	n Buildings Road - PHR Off Ramp (M1D0)
	Road - PHR Off Ramp (M1D0)
) I DIID O - D (N44 CO)
Southern Surface / Compound Surface F	Road - PHR On Ramp (M1C0)
Southern Surface / Compound Wilson R	d Compound
Tunnel Zone 1 TZ01 - N	B Mainline (M110) - Southern Portal to CP09
TZ01 - Pł	HR Off Ramp (M1D0) - Southern Portal to
Tunnel Zone 1 CP85	
Tunnel Zone 1 TZ01 - Pł	HR On Ramp (M1C0) - Portal to CP85
Tunnel Zone 1 TZ01 - SE	3 Mainline (M120) - Portal to CP09
Tunnel Zone 1 TZ01 - Ve	entilation Station 01 Southern (VSO1)
Tunnel Zone 2 TZ02 - N	B Mainline (M110) - CP09 to CP21
Tunnel Zone 2 TZ02 - Pł	HR Off Ramp (M1D0) - CP85, CP88, CP89
Tunnel Zone 2 TZ02 - Pł	HR On Ramp (M1C0) - CP85, CP88, CP89
Tunnel Zone 2 TZ02 - SE	3 Mainline (M120) - CP09 to CP21
Tunnel Zone 2 TZ02 - Su	ubstation 02 (SS02)
Tunnel Zone 3 TZ03 - Di	isaster Recovery Site Wilson (DRS)
Tunnel Zone 3 TZ03 - N	B Mainline (M110) - CP21 to CP31
Tunnel Zone 3 TZ03 - SE	3 Mainline (M120) - CP21 to CP31
Tunnel Zone 3 TZ03 - Su	ubstation 03 Wilson (SS03)
Tunnel Zone 3 TZ03 - Ve	entilation Station 02 Wilson (VS02)
Tunnel Zone 3 Wilson C	Compound
Tunnel Zone 4 TZ04 - N	B Mainline (M110) - CP31 to CP41
Tunnel Zone 4 TZ04 - SE	3 Mainline (M120) - CP31 to CP41
Tunnel Zone 4 TZ04 - Su	ubstation 04 (SS04)
Tunnel Zone 5 Trelawne	ey Compound
Tunnel Zone 5 TZ05 - M	lobile Phone Room (MPR)

Quick reference guide



(2 of 2)

NorthConnex

Site: NorthConnex

Zone: All Zones

Group	Location
Tunnel Zone 5	TZ05 - NB Mainline (M110) - CP41 to CP53
Tunnel Zone 5	TZ05 - Radio Rebroadcast Room (RRB)
Tunnel Zone 5	TZ05 - SB Mainline (M120) - CP41 to CP53
Tunnel Zone 5	TZ05 - Substation 05 Trelawney (SS05)
Tunnel Zone 5	TZ05 - Ventilation Station 03 Trelawney (VS03)
Tunnel Zone 6	TZ06 - NB Mainline (M110) - CP53 to CP65
Tunnel Zone 6	TZ06 - Off Ramp (M1P0) - CP91 to CP97
Tunnel Zone 6	TZ06 - On Ramp (M1Q0) - CP91 to CP97
Tunnel Zone 6	TZ06 - SB Mainline (M120) - CP53 to CP65
Tunnel Zone 6	TZ06 - Substation 06 (SS06)

ERE00

Quick reference guide

Equipment Rooms



CityLink	Site: Transurban VIC Zo	one: CityLink			(1 of 4)
Group	Location	Group	Location	Group	Location
Abutment	Glenferrie Rd Abutment	Equipment Rooms	EREO1	Fan Chambers	Olympic Park Fan Chamber
Abutment	Kingsway Abutment	Equipment Rooms	EREO2	Fan Chambers	Swan Street Shaft/Fan Chamber
Advertising Sign	City Link - White St Gantry	Equipment Rooms	ERE03	LUMS Gantries	Lane Use Management System 1, SL
	Southern Link - Heyington Railbridge	Equipment Rooms	ERE04	LUMS Gantries	Lane Use Management System 10, SL
Advertising Sign	Overpass	Equipment Rooms	ERE05	LUMS Gantries	Lane Use Management System 11, SL
Advertising Sign	Southern Link - Yarra Boulevard Overpass	Equipment Rooms	ERE06	LUMS Gantries	Lane Use Management System 12, SL
Advertising Sign	Southern Link Gibdon Street on Ramp	Equipment Rooms	ERE07	LUMS Gantries	Lane Use Management System 13, SL
Advertising Sign	Sth Eastern Fwy - Gibdon St Overpass	Equipment Rooms	ERE08		Lane Use Management System 2 (TP7A),
Advertising Sign	Tullamarine Fwy - Bell St Overpass	Equipment Rooms	ERE09	LUMS Gantries	SL
Advertising Sign	Tullamarine Fwy - Brunswick St Overpass	Equipment Rooms	ERE10	LUMS Gantries	Lane Use Management System 2A, SL
Advertising Sign	Tullamarine Fwy - Moreland Road Overpass	Equipment Rooms	ERE11	LUMS Gantries	Lane Use Management System 3, SL
Advertising Sign	Tullamarine Fwy - Moreland Road Overpass	Equipment Rooms	ERE12	LUMS Gantries	Lane Use Management System 4, SL
Advertising Sign	Tullamarine Fwy - Napier St Overpass	Equipment Rooms	ERE13	LUMS Gantries	Lane Use Management System 5, SL
Advertising Sign	Western Link Macaulay Road	Equipment Rooms	ERE14	LUMS Gantries	Lane Use Management System 6, SL
All Locations	Burnley Tunnel – All Areas	Equipment Rooms	ERE15	LUMS Gantries	Lane Use Management System 7, SL
All Locations	Domain Tunnel - All Areas	Equipment Rooms	ERE16	LUMS Gantries	Lane Use Management System 8, SL
All Locations	Southern Link - All Areas	Equipment Rooms	ERE17		Lane Use Management System 9
All Locations	Western Link - All Areas	Equipment Rooms	ERW00	LUMS Gantries	(VMSW1A), SL
Building	Operations and Maintenance Building (OMB)	Equipment Rooms	ERW01	LUMS Gantries	Lane Use Management System A, SL
Emergency Egress Tunnel	Emergency Egress Tunnel Cross Passage 10	Equipment Rooms	ERW02	LUMS Gantries	Lane Use Management System B, SL
Emergency Egress Tunnel	Emergency Egress Tunnel Cross Passage 4	Equipment Rooms	ERW03		Lane Use Management System C
Emergency Egress Tunnel	Emergency Egress Tunnel Cross Passage 5	Equipment Rooms	ERW04	LUMS Gantries	(VMSW2C), SL
Emergency Egress Tunnel	Emergency Egress Tunnel Cross Passage 6	Equipment Rooms	ERW05	LUMS Gantries	Lane Use Management System D, SL
Emergency Egress Tunnel	Emergency Egress Tunnel Cross Passage 7	Equipment Rooms	ERW06	LUMS Gantries	Lane Use Management System E, SL
Emergency Egress Tunnel	Emergency Egress Tunnel Cross Passage 8	Fan Chambers	Burnley Primary Fan Chamber	LUMS Gantries	Lane Use Management System F, SL
Emergency Egress Tunnel	Emergency Egress Tunnel Cross Passage 9	Fan Chambers	Burnley Secondary Fan Chamber		0.4

Grant Street Fan Chamber

Fan Chambers

Quick reference guide

(2 of 4)

CityLink

Site: Transurban VIC

Zone: CityLink

0		_			
Group	Location	Group	Location	Group	Location
	RRB1	SL Mainline WB	Batman Ave Exit to Domain Entry Portal	SL Ramps EB	Swan St to TP4
Radio Rebroadcast Room		SL Mainline WB	Batman Ave Exit to Swan St	SL Ramps EB	TP4 to Cremorne St Entry
Refuge Burnley Tunnel	Refuge 1	SL Mainline WB	Batman Ave Exit to Swan St	SL Ramps WB	Batman Ave Off Ramp
Refuge Burnley Tunnel	Refuge 2	SL Mainline WB	Batman Exit to Swan St	SL Ramps WB	Gibdon St On Ramp
Refuge Burnley Tunnel	Refuge 3	SL Mainline WB	Batman Exit to Swan St	SL Ramps WB	Power St On Ramp
SL Mainline EB	Burnley Tunnel B1 - B10	SL Mainline WB	Domain Tunnel D1 - D10	SL Ramps WB	Punt Rd Off Ramp
SL Mainline EB	Burnley Tunnel B11 - B20	SL Mainline WB	Domain Tunnel D11 - 20	SL Ramps WB	Yarra Blvd Off Ramp
SL Mainline EB	Burnley Tunnel B21 - B30	SL Mainline WB	Domain Tunnel D21 - D28	SL Tech Shelter 10 EB	Tech Shelter Punt Rd Interchange
SL Mainline EB	Burnley Tunnel B31 - B40	SL Mainline WB	Domain Tunnel Entry Portal	SL Tech Shelter 11 EB	Tech Shelter Burnley St
SL Mainline EB	Burnley Tunnel B41 - B50	SL Mainline WB	Domain Tunnel Exit Portal	SL Tech Shelter 11A EB	Tech Shelter Mary St
SL Mainline EB	Burnley Tunnel B51 - B59	SL Mainline WB	Domain Tunnel to CityLink Boundary		Tech Shelter Monash Fwy via Yarra
SL Mainline EB	Burnley Tunnel Entry Portal	SL Mainline WB	Footbridge to Flinders St	SL Tech Shelter 13 WB	Blvd
SL Mainline EB	Burnley Tunnel Exit Portal	SL Mainline WB	Gibdon St Entry to Domain Tunnel	SL Tech Shelter 14	Tech Shelter Batman Ave
SL Mainline EB	Burnley Tunnel to Yarra Blvd Entry	SL Mainline WB	Glenferrie Rd to Gibdon St Entry	SL Tech Shelter 8	Tech Shelter Grant St
SL Mainline EB	Flinders St to Footbridge	SL Mainline WB	Kingsway Exit Ramp from Domain Tunnel	SL Tech Shelter 9	Tech Shelter Swan St
SL Mainline EB	Footbridge to Swan St	SL Mainline WB	Punt Rd Exit to Batman Ave Exit	SL Tolling Gantries EB	Tolling Gantry 5A Burnley St
SL Mainline EB	Glenferrie Road to Toorak Rd Exit	SL Mainline WB	Swan St to Footbridge		Tolling Gantry 5B Burnley Tunnel Exit
SL Mainline EB	Swan St to TP4	SL Ramps EB	Burnley St Off Ramp	SL Tolling Gantries EB	Portal
SL Mainline EB	Yarra Blvd Entry to Glenferrie Rd	SL Ramps EB	Burnley Tunnel to Burnley St Off Ramp	SL Tolling Gantries EB	Tolling Gantry 6A Yarra Blvd
	Exhibition Street Extension NB	SL Ramps EB	Burnley Tunnel to Yarra Blvd Entry	SL Tolling Gantries EB	Tolling Gantry 7A Church St
	between Olympic Boulevard and	SL Ramps EB	Church St Exit to Burnley Tunnel		Tolling Gantry 8A Exhibition St
SL Mainline NB	Flinders Street	SL Ramps EB	Church St Off Ramp	SL Tolling Gantries EB	Extension
	Exhibition Street Extension SB	SL Ramps EB	Cremorne St Entry to Church St Exit	SL Tolling Gantries EB	Tolling Gantry 9A Batman Ave
	Between Flinders Street and Olympic	SL Ramps EB	Punt Rd On Ramp	SL Tolling Gantries WB	Tolling Gantry 4A Punt Rd
SL Mainline SB	Boulevard	SL Ramps EB	Ramps Yarra Blvd On Ramp	SL Tolling Gantries WB	Tolling Gantry 4B Batman Ave
		·		SL Tolling Gantries WB	Tolling Gantry 6B Yarra Blvd

Quick reference guide



CityLink

Site: Transurban VIC

Zone: CityLink

	((3)	of	4)
--	---	-----	----	----

Group	Location
SL Tolling Gantries WB	Tolling Gantry 8B Exhibition St Extension
	Tolling Gantry 9B Domain Tunnel Entry
SL Tolling Gantries WB	Portal
Smoke Duct	Burnley Tunnel
Smoke Duct	Domain Tunnel
Speed Camera	B08-09
Speed Camera	B36-37
Speed Camera	D12-13
Speed Camera	D20-21
	Access from B8 Eastbound / D20
Substation 1	Westbound
Substation 2 WB	Swan St
Substation 3 EB	ATCR
Substation 3 EB	Near ATCR
Substation 4	Alexandra Ave
Substation 5	Top of Domain Entry Portal
Substation 6	OMB Car Park
Sump	Burnley Pump Station
Sump	Church St
Sump	Cremorne
Sump	Southbank Interchange
Sump	Yarra Blvd
Sump Room	Swan St Pump Station
Sump Room	Yarra Crossing Pump Station
	Optus Equipment Room -Grant St
Telephone Room	Mezzanine

Group	Location
Telephone	Telstra Equipment Room -Grant St
Room	Mezzanine
Telephone	Vodafone Equipment Room-Grant St
Room	Mezzanine
Vent Stack	Burnley
Vent Stack	Grant St
Vent Stack	Swan St
Viaduct	Elevated Rd Viaduct - Northbound
Viaduct	Elevated Rd Viaduct - Southbound
	SL VMSE5A EB - Bottom of Yarra Blvd On
VMS	Ramp
VMS	SL VMSE7A EB - Mary St
VMS	SL VMSW0A WB - West of Toorak Rd
VMS	SL VMSW1A WB - Heyington
VMS	SL VMSW2A WB - Gibdon St
VMS	SL VMSW2B WB - East of Church St
VMS	SL VMSW2C WB - East of Punt Rd
	WGF VMSE1A EB - WGF Shell Service
VMS	Station
VMS	WGF VMSE1B EB - East of Montague St
VMS	WGF VMSE1C EB - West of Kings Way
VMS	WGF VMSOHVD1 EB - Westgate OHVD
VMS	WGF VMSOHVD2 EB - Kingsway on ramp
VMS	WGF VMSOHVD4 EB - Monash inbound
VMS	WGF VMSOHVD5 EB - Monash inbound

Group	Location
VMS	WGF VMSW5A WB - WGF OB - Bertie St
VMS	WL VMSN1A NB - Ramp N
VMS	WL VMSN1B NB - Ramp M
VMS	WL VMSN3A NB - North of Dynon Rd
VMS	WL VMSN4A NB - Mt Alexander Rd entry
VMS	WL VMSN5A NB - South of Wilson St
VMS	WL VMSN7A NB - Bell St entry
VMS	WL VMSN7B NB - Bulla Rd exit
VMS	WL VMSS1A SB - Bulla Rd
VMS	WL VMSS1B SB - Bell St
VMS	WL VMSS3A SB - South of Moreland Rd
VMS	WL VMSS3B SB - Brunswick Rd exit
VMS	WL VMSS5A SB - Macaulay Rd
VMS	WL VMSS7A SB - South of Footscray Rd
Water Treatment	
Plant	Swan St Behind Substation 2
WL Mainline NB	Bolte Towers West
WL Mainline NB	Brunswick Rd Entry to Moreland Rd Exit
WL Mainline NB	Brunswick Rd Entry to Moreland Rd Exit
WL Mainline NB	Dynon Rd Entry to Racecourse Rd Exit
WL Mainline NB	Footscray Rd Exit to Dynon Rd Entry
WL Mainline NB	Moreland Rd Exit to Pascoe Vale Rd Exit
WL Mainline NB	Pascoe Vale Rd Exit to Bulla Rd Overpass
WL Mainline NB	Racecourse Rd Exit to Brunswick Rd Entry

Quick reference guide



CityLink

Site: Transurban VIC

Zone: CityLink

(4 of 4)

Group	Location
WL Mainline NB	Westgate Fwy to Footscray Rd Exit
WL Mainline SB	Bell St Exit to Moreland Rd Entry
	Bell St to Moreland Rd Collector
WL Mainline SB	Distributor
WL Mainline SB	Bolte Towers East
WL Mainline SB	Brunswick Rd Exit to Flemington Rd Exit
WL Mainline SB	Bulla Rd Overpass to Bell St Exit
WL Mainline SB	Bulla Road to Bell St Collector Distributor
WL Mainline SB	Dynon Rd Exit to Footscray Rd Exit
WL Mainline SB	Flemington Rd Exit to Dynon Rd Exit
WL Mainline SB	Footscray Rd Exit to Westgate Fwy
WL Mainline SB	Moreland Rd Entry to Brunswick Rd Exit
WL Ramps NB	Bell St On Ramp
WL Ramps NB	Brunswick Rd On Ramp
WL Ramps NB	Bulla Rd Off Ramp
WL Ramps NB	Dynon Rd On Ramp
WL Ramps NB	Footscray Rd Off Ramp
WL Ramps NB	Footscray Rd On Ramp
WL Ramps NB	Moreland Rd Off Ramp
WL Ramps NB	Mt Alexander Rd On Ramp
WL Ramps NB	Pascoe Vale Rd Off Ramp
WL Ramps NB	Racecourse Rd Off Ramp
WL Ramps NB	Ramp M
WL Ramps NB	Ramp N
WL Ramps SB	Bell St CD On Ramp

Group	Location
WL Ramps SB	Brunswick Rd Off Ramp
WL Ramps SB	Bulla Rd On Ramp
WL Ramps SB	Dynon Rd Off Ramp
WL Ramps SB	Flemington Rd Off Ramp
	Footscray Rd Exit to Westgate Fwy All
WL Ramps SB	Ramps
WL Ramps SB	Footscray Rd Off Ramp
WL Ramps SB	Footscray Rd On Ramp
WL Ramps SB	Moreland Rd On Ramp
WL Ramps SB	Racecourse Rd On Ramp
WL Ramps SB	Ramp L
WL Ramps SB	Ramp P
WL Ramps SB	Ramp Z
WL Tech Shelter 1 SB	Tech Shelter Greenbank St
	Tech Shelter Tullamarine Fwy South of
WL Tech Shelter 2 SB	Albion St
WL Tech Shelter 3 SB	Tech Shelter 129 Manningham St Parkville
	Tech Shelter Cnr Macaulay Rd and Langford
WL Tech Shelter 4 SB	St North Melbourne
WL Tech Shelter 5 SB	Tech Shelter Dudley St under TP3
WL Tech Shelter 6 NB	Tech Shelter Turner St Port Melbourne
WL Tolling Gantries NB	Tolling Gantry 1B Moreland Rd
WL Tolling Gantries NB	Tolling Gantry 2B Macaulay Rd
WL Tolling Gantries NB	Tolling Gantry 3B Bolte Bridge
WL Tolling Gantries SB	Tolling Gantry 1A Moreland Rd

Group	Location
WL Tolling	
Gantries SB	Tolling Gantry 2A Macaulay Rd
WL Tolling	
Gantries SB	Tolling Gantry 3A Bolte Bridge